

## Road Running Technical Council USA Track & Field Measurement Certificate



Name of the course Chessie 10K	Distance 10 km
Location (state) VA	(city) Lexington
Type of course: Road Race	
Measuring Methods: Steel Tape & Bicycle	
Measured By Dave Rogers, 275 Grandview Court, Kingsp	oort, TN 37664, (423)502-2459, dave_carla@chartertn.net
Race Contact Eric Sheffield, 1 South River Road, Buena	/ista, VA 24416, (540)261-4306, runthechessie@gmail.com
Date(s) when course measured: 05/30/2022	
Number of measurements of entire course: 2 Course of	Configuration: Several out/back sections
Elevation (meters above sea level) Start 275.00 Finish	275.00 Lowest 264.00 Highest 284.00
Straight line distance between start and finish Om	Drop <u>0.00</u> m/km Separation <u>0.00</u> %
Type of surface: Paved 0 % Dirt 0 % Gravel	100 % Grass <u>0 %</u> Track <u>0 %</u>
Effective date of certification: June 13, 2022	Certification code: VA22003DJR
	Note to Race Director: Use this Certification Code
	in all public announcements relating to your race.

## Be It Officially Noted That

Based on examination of data provided by the above named measurer, the course described above and in the map attached is hereby certified as reasonably accurate in measurement according to the standards adopted by the Road Running Technical Council. If any changes are made to the course, this certification becomes void, and the course must then be recertified.

**Verification of Course ---** In the event a National Open Record is set on the course, or at the discretion of USA Track & Field, a verification measurement may be required to be performed by a member of the Road Running Technical Council. If such a remeasurement shows the course to be short, then all pending records will be rejected and the course certification will be cancelled.

This certification expires on December 31 of the year: | 2032

AS NATIONALLY CERTIFIED BY:

Date: June 13, 2022

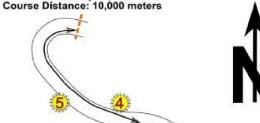
Dave Rogers - USATF/RRTC Certifier - 275 Grandview Court, Kingsport TN 37664

(423) 502-2459 - dave\_carla@chartertn.net

## Chessie 10K Lexington, Virginia

## Measured by:

Dave Rogers
USATF Regional Certifier
World Athletics / AIMS Grade A
dave\_carla@chartertn.net
Lynwood Wagner
World Athletics / AIMS Grade B
onjwagner@hotmail.com
Measured on: May 30, 2022





Chessie 10K Landmarks – All are marked by rebar stakes with zip tie labels.

Start / Finish: Even with 4' high buried cable warning stand pipe about 3' from E profile of I-81 where it crosses Maury River. Pipe is labeled "WARNING / BURIED / FIBER OPTIC / CABLE."

Mile 1: 37° 46′ 24.15″, 79° 23′ 17.11″

East TA: 37° 46′ 08.18″, 79° 22′ 52.57″ – 26′ 7 ½″ @ 279 ° from the top of slanted steel stake in edge of field across trail. Also, 382′ with curve of trail from steel plate at West end of South River Bridge.

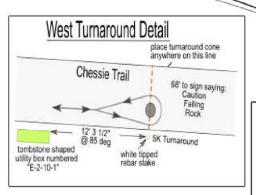
Mile 2: 37° 46′ 24.39″, 79° 23′ 10.03″

Mile 3: 37° 46′ 42.08″, 79° 23′ 54.88″

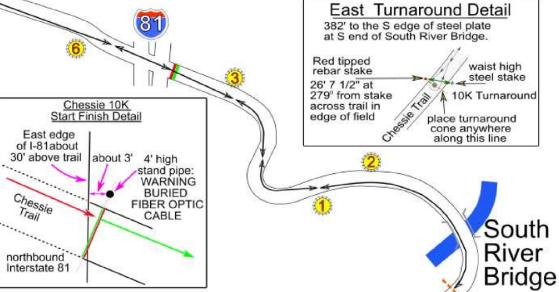
Mile 4: 37° 47′ 01.50″, 79° 24′ 55.89″

West TA: 37° 47′ 17.92″, 79° 25′ 12.29″ – 12′ 3 ½″ at 85° from NE corner of Utility Box E-2-10-1. 68′ W of CAUTION FALLING ROCKS sign.

Mile 5: 37° 47′ 06.71″, 79° 25′ 14.90″



This course was measured using the full width of the road and the Shortest Possible Route (SPR).



370 46' 48.41", 790 24' 14.56"